# **Copy of Dreamland Resort Emergency Web Page**

The following information will provide an overview of the emergency procedures in effect at Dreamland Resort and a guide to the location of medical facilities available in this area. Police services in this area are provided by the Ontario Provincial Police (OPP) and the Hastings Village Fire Department. Scroll down this page for detailed information on the following topics.

Emergency Telephone Location
911 Calling Procedures From Dreamland Resort
Emergency Request for Assistance Procedure
AED (Automated External Defibrillator) Location
Walk-in Clinic Locations
Hospital Locations
Child Safety
Non-Emergency Police and Fire Department Phone Numbers

#### **Dreamland Resort Emergency Telephone Location**

A land-line emergency telephone is available 24/7 outside the entrance to the office.

#### 911 Calling Procedures From Dreamland Resort

#### **Calling From a Land-Line**

If you are calling 911 from a land-line telephone in your unit or the emergency phone at the office, the 911 operator will see the location noted below on their screens. They will require your site number.

#### **Calling From a Cell Phone**

If you are calling 911 from a cell phone, the 911 operator will require the following information:

Dreamland Resort 885 River Road West Asphodel Norwood, R.R. # 3 Hastings Your Site Number

### **Emergency Request for Assistance**

The following procedure has been designed to alert the park staff, residents, and guests of an emergency situation.

Using an emergency air horn or a car horn, sound three 1-2 second blasts on the horn within a 10 second time frame. Repeat this signal until help arrives. In an emergency, you can also use your key fob to remotely activate your car horn or car alarm.

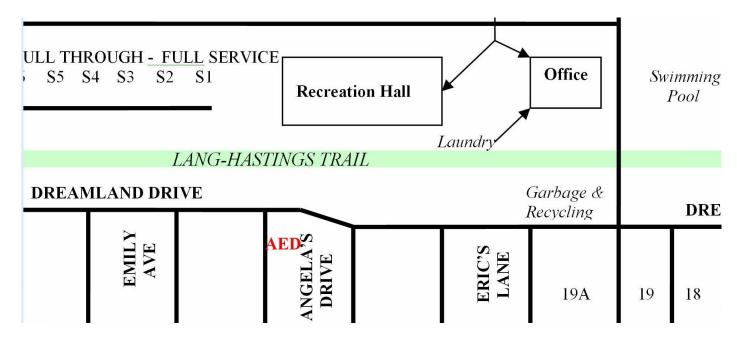
- a) Park staff and/or park residents should come to your location to assist.
- b) If 911 has not yet been called, ask one of the first responders to make the call.
- c) If it appears that the Automated External Defibrillator (AED) may be required for the emergency, one of the first people to arrive should retrieve the AED from the cabinet at the corner of Dreamland Drive and Angela's Drive.
- d) One of the responders should proceed to the front gate with a gate card to allow emergency vehicles into the park, and direct them to the location of the emergency.
- e) Notify park owners. Ensure the park owners (Albert & Zita Crowley and family) are aware of the emergency.

Residence Phone: 705-696-3423 Office Phone: 705-696-9888

#### **AED (Automated External Defibrillator) Location**

The seasonal residents of Dreamland Resort have donated an AED (Automated External Defibrillator).

The AED is available 24/7 and is located in a box at the corner of Dreamland Drive and Angela's Drive. From the office, enter the resort past the entrance gate and turn right (west) on the first cross-road (not the walking trail). Walk west about 100 metres and go past the Angela's Drive sign – look ahead above the hedge – the AED is in a box at the corner of the hedge. An alarm will sound when the AED is removed from the box.



#### **Walk-in Clinic Locations**

## Lansdowne Place Walk-In Clinic (Walk-In Only - No Pre-Bookings) (31 km)

A walk-in clinic is available during limited hours in the Lansdowne Place Shopping Mall in Peterborough. It is suggested that you call before leaving for the clinic as their hours may vary due to weather, holidays, or Doctor schedules.

The clinic is located upstairs in the Superstore. Enter the store via the main mall entrance. The stairs and elevator to the clinic are on your right just after entering the store.

Lansdowne Place Walk-In Clinic (Located upstairs in the Loblaw's Superstore) 645 Lansdowne St West Peterborough, ON K9J 7Y5 705-775-1516

Clinic Hours: Monday – Friday 9am – 7pm

Saturday & Sunday 10am – 2pm

The last walk-in patients will be accepted 30 minutes to 1 hour prior to closing depending on how busy they are.

Driving Directions: From the resort, turn right towards Hastings, then make the first left turn (north) on the 6th line to the next intersection at County Road 2. Turn left (west) on County Road 2 and continue west to County Road 38. Turn right (north) on County Road 38 and proceed to the lights at Hwy 7. Turn left (west) on Hwy 7. Take Hwy 7 to Peterborough. At the lights where Hwy 7 turns left, continue straight ahead. As you enter Peterborough it becomes Lansdowne Street. Continue west on Lansdowne Street. After passing the Monaghan Road intersection you will see Sears and the Lansdowne Place Mall on your left. Turn left at the next intersection (High Street). You will see the Loblaw's Superstore straight ahead of you. The main entrance to the Superstore is at the left end via a mall entrance.

## Peterborough Clinic (Pre-booked Walk-In Clinic) (34 km)

The Peterborough Clinic is located across from the hospital in Peterborough.

To book an appointment: 705-740-6880 Phone lines open Monday - Friday at 8:30 AM

Clinic Hours: Monday - Thursday 8:30am - 5pm

Friday 9:00am - 5pm

Peterborough Clinic 26 Hospital Drive Peterborough, ON K9J 7C3 705-740-6880 www.ptboclinic.com

Driving Directions: From the resort, turn right towards Hastings, then make the first left turn (north) on the 6th line to the next intersection at County Road 2. Turn left (west) on County Road 2 and continue west to County Road 38. Turn right (north) on County Road 38 and proceed to the lights at Hwy 7. Turn left (west) on Hwy 7. Take Hwy 7 to Peterborough. At the lights where Hwy 7 turns left, continue straight ahead. As you enter Peterborough it becomes Lansdowne Street. Continue west on Lansdowne Street. Look for the Brewer's Retail on the right. Turn right on Monaghan Road. Proceed north on Monaghan Road, then left onto Charlotte Street. Turn right onto Hospital Drive (At the bend by the Peterborough Medical Centre)



Web Page URL: http://dreamlandresort.homestead.com/2011Pages/2011Emergency.html

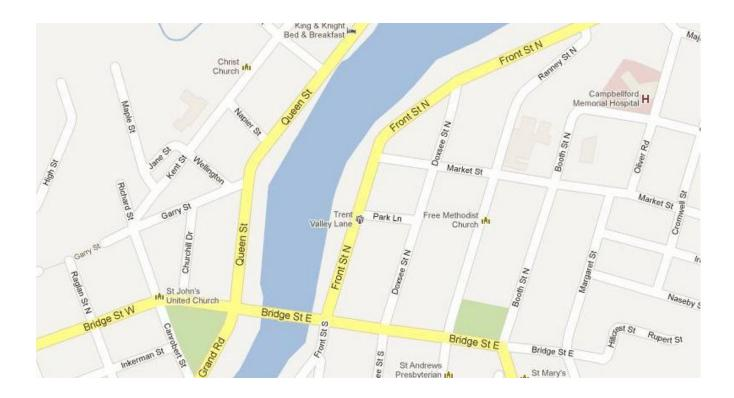
#### **Hospital Locations** (24 Hours)

There are three hospital emergency departments in this area. A major regional hospital is located in Peterborough, with smaller hospitals available in Campbellford and Cobourg. Hospitals are listed by driving distance from Dreamland Resort.

### **Campbellford Memorial Hospital (21 km)**

Campbellford Memorial Hospital 146 Oliver Road Campbellford, ON K0L 1L0 705-653-1140

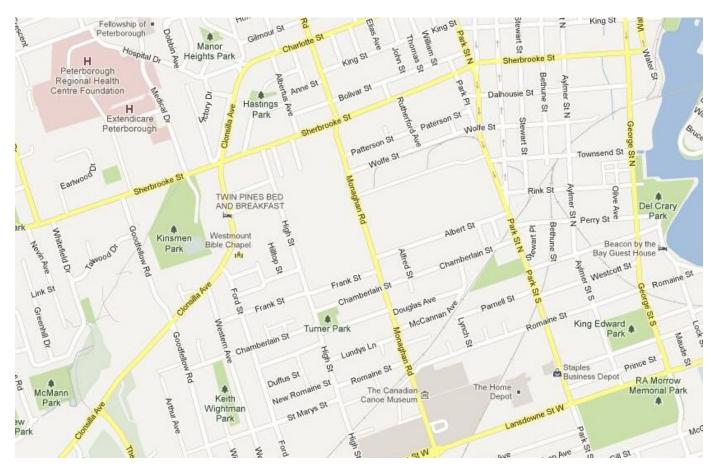
Driving Directions: From the resort, turn right towards Hastings and continue east along River Road and Front Street to the lights in Hastings. At the lights, turn right on Bridge Street (Hwy 45). Drive south on Bridge Street. Just past the two gas stations, turn left (south) on Route 25. Continue south on Route 25 to the intersection of Route 35. Turn left on Route 35 and continue east to the T Junction at Hwy 30. Turn right on Hwy 30 and continue into Campbellford on Bridge Street. At the lights, proceed straight ahead on Bridge Street over the bridge into downtown Campbellford. Go through downtown Campbellford and past the park on the left, then make a left turn on Booth Street North. Continue along Booth Street North to the hospital.



### Peterborough Regional Health Centre (35 km)

Peterborough Regional Health Centre
1 Hospital Drive
Peterborough, ON
Canada
K9J 7C6
705-743-2121 (voice-activated telephone system)
info@prhc.on.ca

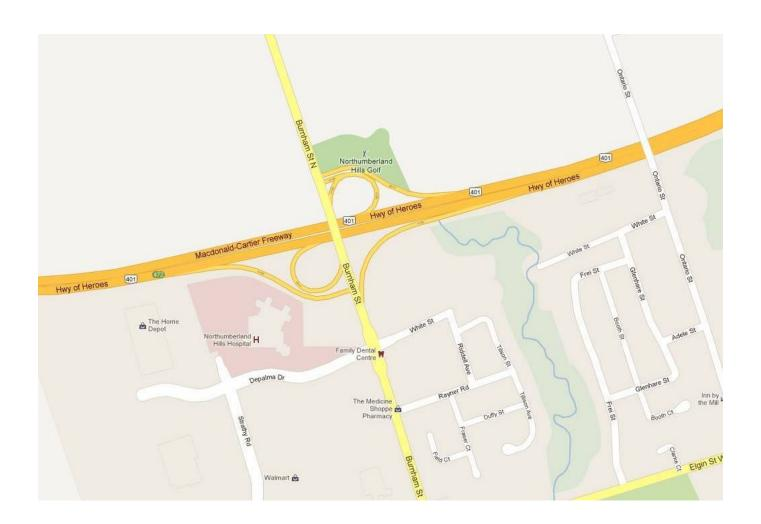
Driving Directions: From the resort, turn right towards Hastings, then make the first left turn (north) on the 6th line to the next intersection at County Road 2. Turn left (west) on County Road 2 and continue west to County Road 38. Turn right (north) on County Road 38 and proceed to the lights at Hwy 7. Turn left (west) on Hwy 7. Take Hwy 7 to Peterborough. At the lights where Hwy 7 turns left, continue straight ahead. As you enter Peterborough it becomes Lansdowne Street. Continue west on Lansdowne Street. Look for the Brewer's Retail on the right. Turn right on Monaghan Road. Proceed north on Monaghan Road, then left onto Charlotte Street. Turn right onto Hospital Drive (At the bend by the Peterborough Medical Centre)



## Northumberland Hills Hospital – Cobourg (49 km)

Northumberland Hills Hospital 1000 DePalma Dr. Cobourg, ON K9A 5W6 905-372-6811 (Long Distance Call)

Driving Directions: From the resort, turn right towards Hastings and continue east along River Road and Front Street to the lights in Hastings. At the lights, turn right on Bridge Street (Hwy 45). Continue south on Hwy 45 to Hwy 401. Drive west on Hwy 401 (towards Toronto) to the next exit. Take Exit # 472 south onto Burnham Street. Turn west onto DePalma Drive.



### **Child Safety**

Do your children know your site number? Surprisingly, they probably don't. Please make sure your children know your site number so that if they have a problem we can find you easily.

Parents are reminded that they are responsible for their children at all times. Playgrounds are not monitored and lifeguards are not posted at the pool or waterfront.

**Non-Emergency Police and Fire Department Phone Numbers** 

Ontario Provincial Police 1-888-310-1122

705-653-3300 (Admin Campbellford 8 - 4 Mon - Fri)

Hastings Village Fire Department 705-696-2127